Knowledge Organiser

Strand: Geography - Comparing the UK with America

Year 4/5 - What is the fun in exploring?





<u> What should I already know?</u>.

Locate on a map- Human and physical characteristics of the UK.

Study geographical similarities and differences between regions in the UK.

Name and locate counties and cities of the UK.

Use maps, atlases, globes and digital / computer mapping to locate countries and

Know different types of settlement.


Key Vocabulary

human geography, physical geography, rivers, mountains, population, settlements, trade, hills, coast, latitude, longitude, Equator, Tropics of Capricorn, Tropics of Cancer, Arctic Circle, Antarctic Circle, Prime/Greenwich Meridian,


Resources to help me with my learning!


https://www.bbc.co.uk/bitesize/subjects/zbkw2hv

https://teachers.thenational.academy/lessons/what-is-the-geography-of-england-69j3at?from_query=geography










What will I know by the end of this unit?



- I know where the United Kingdom, Europe, Russia, North America and South America are located on a map.
- I know some physical geographical features of the above places including rivers and mountains
- I know some human geographical features of the above place including population, settlements and trade
- I know some counties and cities in the United Kingdom
- I know some countries/states/cities in North and South America
- I know some geographical features in the United Kingdom including hills, mountains, coasts, and rivers
- I know some human geographical features in the United Kingdom including populations, cultures, languages settlements and trade
- I know where the invisible lines of latitude and longitude are: Equator, The Tropics of Capricorn and The Tropics of Cancer, Arctic Circle, Antarctic Circle, Prime/Greenwich Meridian
- I know some similarities and difference between the United Kingdom and North America and South American
- I know the eight points of a compass.

